

MONA OFFSHORE WIND PROJECT

Environmental Statement

Volume 7, Annex 6.5: Landscape visualisations Part 3 (Viewpoint 16 – Viewpoint 30)

Reference Number: MOCNS-J3303-RPS-10188 Document Reference: F7.6.5 APFP Regulations: 5(2)(a) February 2024 F01

Image of an offshore wind farm



MONA OFFSHORE WIND PROJECT

Document status					
Version	Purpose of document	Authored by	Reviewed by	Approved by	Review date
F02	Application	RPS	Mona Offshore Wind Limited	Mona Offshore Wind Limited	Feb 2024
Prepared by:	Prepared for:				
RPS	Mona Offshore Wind Ltd.				





Representative Viewpoint 16: View southwest from public footpath 206/999 to the southeast of Pengwern College





Representative Viewpoint 16: View southwest from public footpath 206/999 to the southeast of Pengwern College



COMPLEX - EnBlu

Representative Viewpoint 17: View southwest from pubic footpath 208/10 to the west of Upper Denbigh Road



Representative Viewpoint 17: View southwest from pubic footpath 208/10 to the west of Upper Denbigh Road




Representative Viewpoint 18: View southwest from Graig Fawr summit, Clwydian Range and Dee Valley National Landscape



Representative Viewpoint 18: View southwest from Graig Fawr summit, Clwydian Range and Dee Valley National Landscape

Mona Offshore Wind Project JSL3999

Proposed illustrative summer Year 15 Annex 6.5 Figure 36






Representative Viewpoint 19: View southwest from Offa's Dyke Path / public footpath 405/12, Prestatyn hillside, Clwydian Range and Dee Valley National Landscape



REPE – ℇոՑຟ 🌼

Representative Viewpoint 19: View southwest from Offa's Dyke Path / public footpath 405/12, Prestatyn hillside, Clwydian Range and Dee Valley National Landscape



COMPLEX EASY — ຬոՑຟ 👹

Representative Viewpoint 20: View southeast from the Wales Coast Path at Pont y Ddraig footbridge over the River Clwyd, Kinmel Bay, Rhyl





Representative Viewpoint 20: View southeast from the Wales Coast Path at Pont y Ddraig footbridge over the River Clwyd, Kinmel Bay, Rhyl



Representative Viewpoint 21: View southwest from B5429, adjacent to Criccin Cross, southeast of Rhuddlan



Representative Viewpoint 21: View southwest from B5429, adjacent to Criccin Cross, southeast of Rhuddlan





Representative Viewpoint 22: View west from public footpath 210/6 north of Wern Ddu

70.0596.00






Representative Viewpoint 22: View west from public footpath 210/6 north of Wern Ddu





Representative Viewpoint 30: View east beyond southern end of public bridleway 208/3, adjacent to Coed Esgob (currently not publicly accessible)



REPE – ℇոՑຟ 🌼

